Industrial Site - Neenah WI



WISCONSIN ECONOMIC DEVELOPMENT CORPORATION

South Park Industrial Center Expansion Area 1712 Dixie Road, Neenah, Wisconsin 54956 - Winnebago County



Property Details

Type of space: Industrial, Business Park, Light Mfg, Research and Development, Whse/Dist, Data Center, Vacant Land Min Size: 1 acres Max Size: 60 acres Last Updated: 1/27/2021

Documents

Industrial Expansion Map market sheet.pdf



Availability

For Sale: Yes Sale Price: \$35,000.00 In Business Park: Yes Business Park Name: South Park

Description

Located adjacent to Interstate 41, this ready-to-build site is approximately 60 acres in size and within the City of Neenah's Southpark Industrial Center. The site is owned by the City of Neenah and can be subdivided to meet your needs.

Site Details

Lot Size: 60 Acres Contiguous Acres Available for Development: 60 Zoning: I-1, Planned Industrial Center District

Transportation

Distance to major interstate: 1.5 Nearby Interstate: I-41 Distance to Major Commercial Airport: 12

Utilities

Electric Service: Yes Electric Service Provider: WE Energies KVA: 5000-6000

Natural Gas Service: Yes Gas Provider: WE Energies Natural Gas Line Size: 4-inch Sewer Service: Yes Sewer Provider: City of Neenah Sewer Line Size: 15-inch Water Service: Yes Water Service Provider: City of Neenah Water Line Size: 16-inch

Other

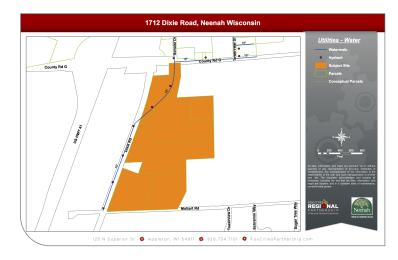
TIF - Tax Increment Financing Area: Yes

Property Contact

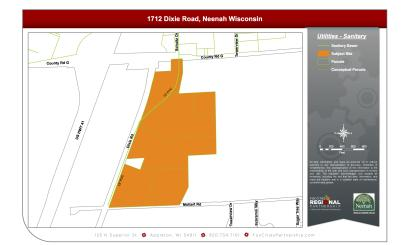
Company: City of Neenah Name: Brad Schmidt Phone: (920) 886-6126 Email: bschmidt@ci.neenah.wi.us Website: www.ci.neenah.wi.us

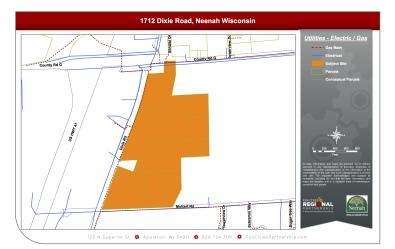
Community Contact

Name: Brad Schmidt Organization: City of Neenah Phone: (920) 886-6126 Email: bschmidt@ci.neenah.wi.us

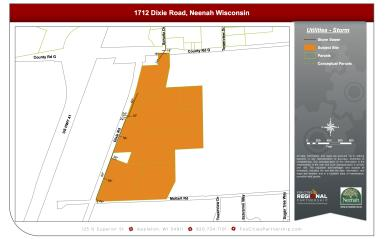


Utilities Water-Neenah9.png



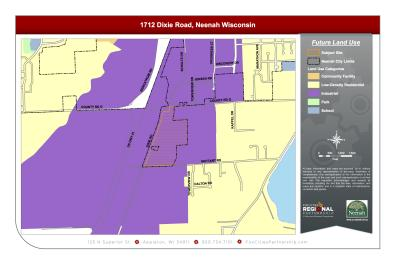


Utilities Elec:Gas-Neenah10.png



Utilities Storm-Neenah8.png

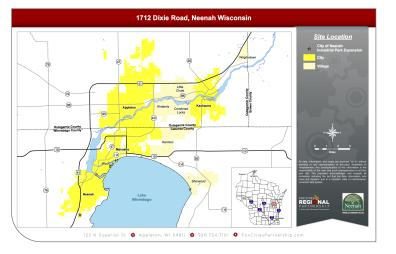
Utilities Sanitary-Neenah7.png



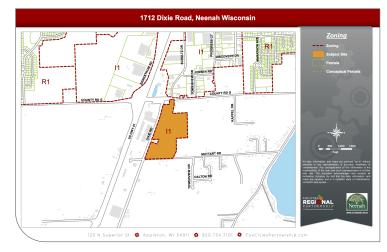
Future Land Use--Neenah5.png



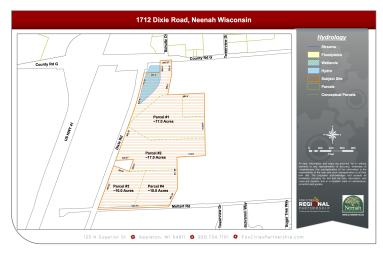
Aerial:Topo-Neenah3.png



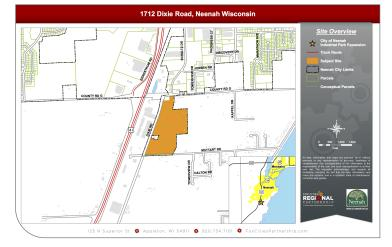
Site Location-Neenah1.png



Zoning-Neenah4.png



Hydrology-Neenah6.png



Site Overview-Neenah2.png